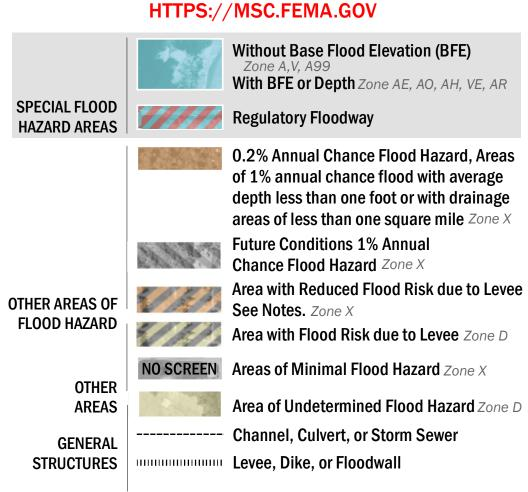


SEE FIS REPORT FOR DETAILED LEGEND AND INDEX MAP FOR FIRM PANEL LAYOUT THE INFORMATION DEPICTED ON THIS MAP AND SUPPORTING **DOCUMENTATION ARE ALSO AVAILABLE IN DIGITAL FORMAT AT**



18.2 Cross Sections with 1% Annual Chance

17.5 Water Surface Elevation

Coastal Transect

--------- Profile Baseline

OTHER

FEATURES

Coastal Transect Baseline

Hydrographic Feature

Jurisdiction Boundary

----- 513 ---- Base Flood Elevation Line (BFE)

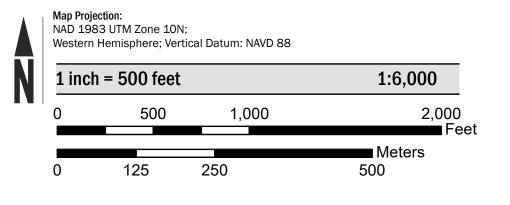
Limit of Study

For information and questions about this Flood Insurance Rate Map (FIRM), available products associated with this FIRM, including historic versions, the current map date for each FIRM panel, how to order products, or the National Flood Insurance Program (NFIP) in general, please call the FEMA Mapping and Insurance eXchange at 1-877-FEMA-MAP (1-877-336-2627) or visit the FEMA Flood Map Service Center website at https://msc.fema.gov. Available products may include previously issued Letters of Map Change, a Flood Insurance Study Report, and/or digital versions of this map. Many of these products can be ordered or obtained directly from the website.

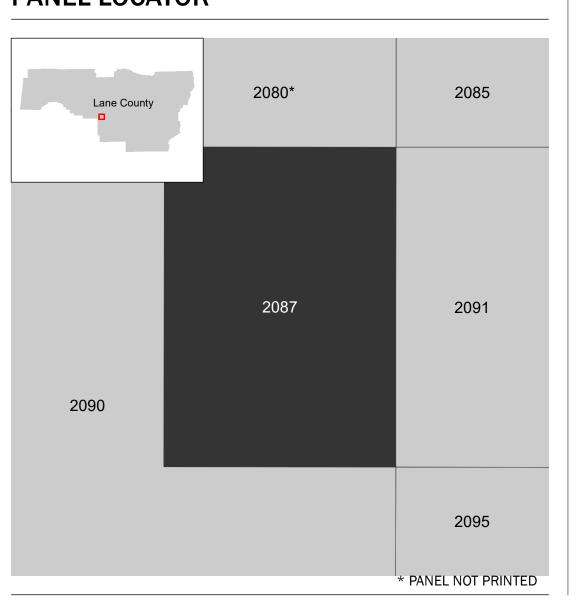
Communities annexing land on adjacent FIRM panels must obtain a current copy of the adjacent panel as well as the current FIRM Index. These may be ordered directly from the Flood Map Service Center at the number listed

For community and countywide map dates refer to the Flood Insurance Study Report for this jurisdiction. To determine if flood insurance is available in this community, contact your Insurance agent or call the National Flood Insurance Program at 1-800-638-6620.

Base map information shown on this FIRM was derived from multiple sources. including digital imagery provided by the National Agriculture Imagery Program, dated 2016



PANEL LOCATOR



FEMA ational Flood Insurance Program FLOOD INSURANCE RATE MAP LANE COUNTY, OREGON PANEL 2087 OF 2975 Panel Contains: PANEL SUFFIX COMMUNITY NUMBER COTTAGE GROVE, CITY 410120 OF LANE COUNTY 415591 2087

S ZONE X

REVISED PRELIMINARY 4/18/2025

NATIONAL FLOOD INSURANCE PROGRAM

VERSION NUMBER 2.5.3.0 **MAP NUMBER** 41039C2087G **MAP REVISED**